

## **BOHERBOY ROAD** MIXED TENURE DEVELOPMENT






## **SHERIDAN PARK** HOUSES & APARTMENTS



## SHERIDAN PARK OFFICIAL OPENING





# CITY NORTHWEST QUARTER REGENERATION



## PHASE 2A HOUSES & APARTMENTS

## **CHURCHFIELD PLACE EAST** HOUSES



## **ST. JOHN'S WELL** HOUSES







## **DEANROCK HOUSING PROJECT**



## **DEANROCK HOUSING PROJECT**

# DEANROCK HOUSING PROJECT









### **OLD WHITECHURCH ROAD EXISTING PLAN** LOCAL INFRASTRUCTURE HOUSING ACTIVATION FUND (LIHAF)



## **OLD WHITECHURCH ROAD** ENABLING WORKS PLAN LOCAL INFRASTRUCTURE HOUSING ACTIVATION FUND (LIHAF)



OLD WHITECHURCH ROAD PROPOSED MIXED TENURE DEVELOPMENT LOCAL INFRASTRUCTURE HOUSING ACTIVATION FUND (LIHAF)










# 









# **BARRACK STREET** APARTMENTS



# **WOODS STREET** APARTMENTS



## **CHURCH ROAD** HOUSES & APARTMENTS








## **ARUS MHUIRE** SHELTERED HOUSING SCHEME







# CITY NORTHWEST QUARTER REGENERATION



## PHASE 1B HOUSES & APARTMENTS

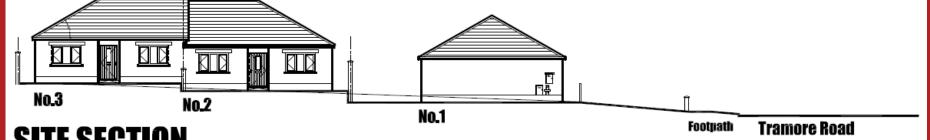


# PHASE 1B HOUSES & APARTMENTS



## WHITE STREET HOUSES & APARTMENTS

#### $\langle \rangle$ $\triangleleft$ 0 년 유민 No.2 Π No.1 Footpath **Tramore Road SITE SECTION**



# **TRAMORE ROAD** SHELTERED HOUSING

#### **BISHOPSTOWN** SUPPORTED STUDENT ACCOMMODATION





**Action Plan for Housing and Homelessness** 



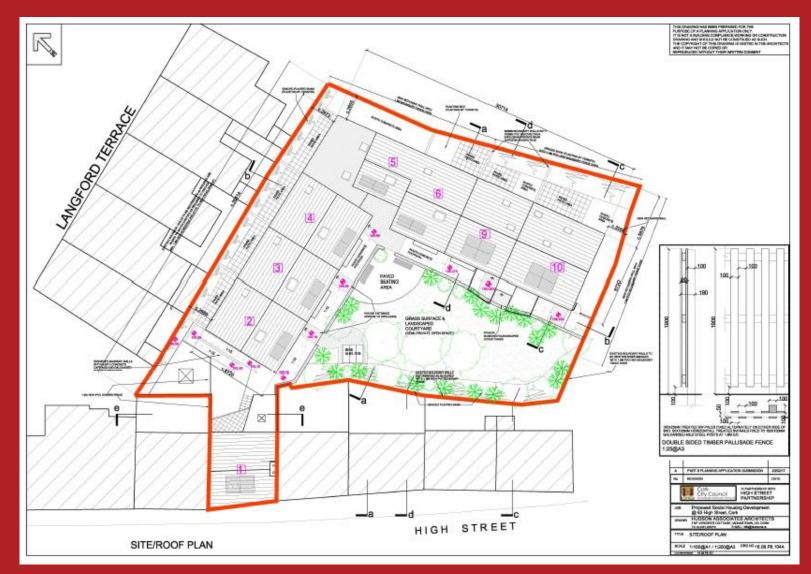


## **ARD AOIBHINN HOUSES**

### **CORCORAN'S QUAY** HOUSES



### **HIGH STREET** HOUSES



#### < A 80.22 × €i₿ 200--.... 14 18 16 15 13 21-20 19 17 22 23 24 25 1/1L 73.6 OFL 70.8 FL - 73.60 Þ 20 L - 77.80 18 Ľ۸ Ŀ٨ ÷ SHARED SURFACE ROADWAY 10.10 71.72 1111 220 1 Ø 17 0 21 31 ₫в 88.00 AVES 78.48 SHARED SURFICE ROADINAN 1 $\psi$ 7 4 74.25 4 68.90 11 12 1 10 8 9 =+ 5 1 3 2 40 F.F.L. 64,030 EAVE3-69.1 RIDGE-70.43 65,61 068,99 12 F.F.L. 64,47 EAVES \$9.07 RIDGE 70.27 FECTOR SALE BLARNEY STREET 6840 FFU 50 19 EAVES 70.07 RIDGE 71.47 <u>...</u>

#### **BLARNEY STREET** HOUSES

#### **FARRANREE** SHELTERED HOUSING

